

Far East Community Area

Planning Team Meeting #1

Attendees: What do you enjoy most about the Far East Community Area?

Beverly Houston, Quiet Creek HOA President -

Excited to learn more about the process

Maria De La Garza, 25 year resident - Love a lot of green; a lot of land; we need all the trees we can get for air quality

Lindsey Logan, Paloma resident, SAGE - A lot of potential in this area; room for growth

Anita (Nita) Franklin, Dellcrest Area N'Hood Association President & Secretary - Love the area; the arts & culture

Edwin Miles, Alamo City Black Chamber of Commerce - Excited to support the planning of growth Melanie Cowart, Alpha Kappa Alpha - affordable housing construction and advocacy


Christine Vina, VIA - Really wanted to be on this team for this phase; excited to learn more about the area & help move toward a more sustainable future

Uchennaya (Uche) Ogba, Alamo City Black Chamber of Commerce - Supporting local businesses & growth; additional green space

EQUITY:

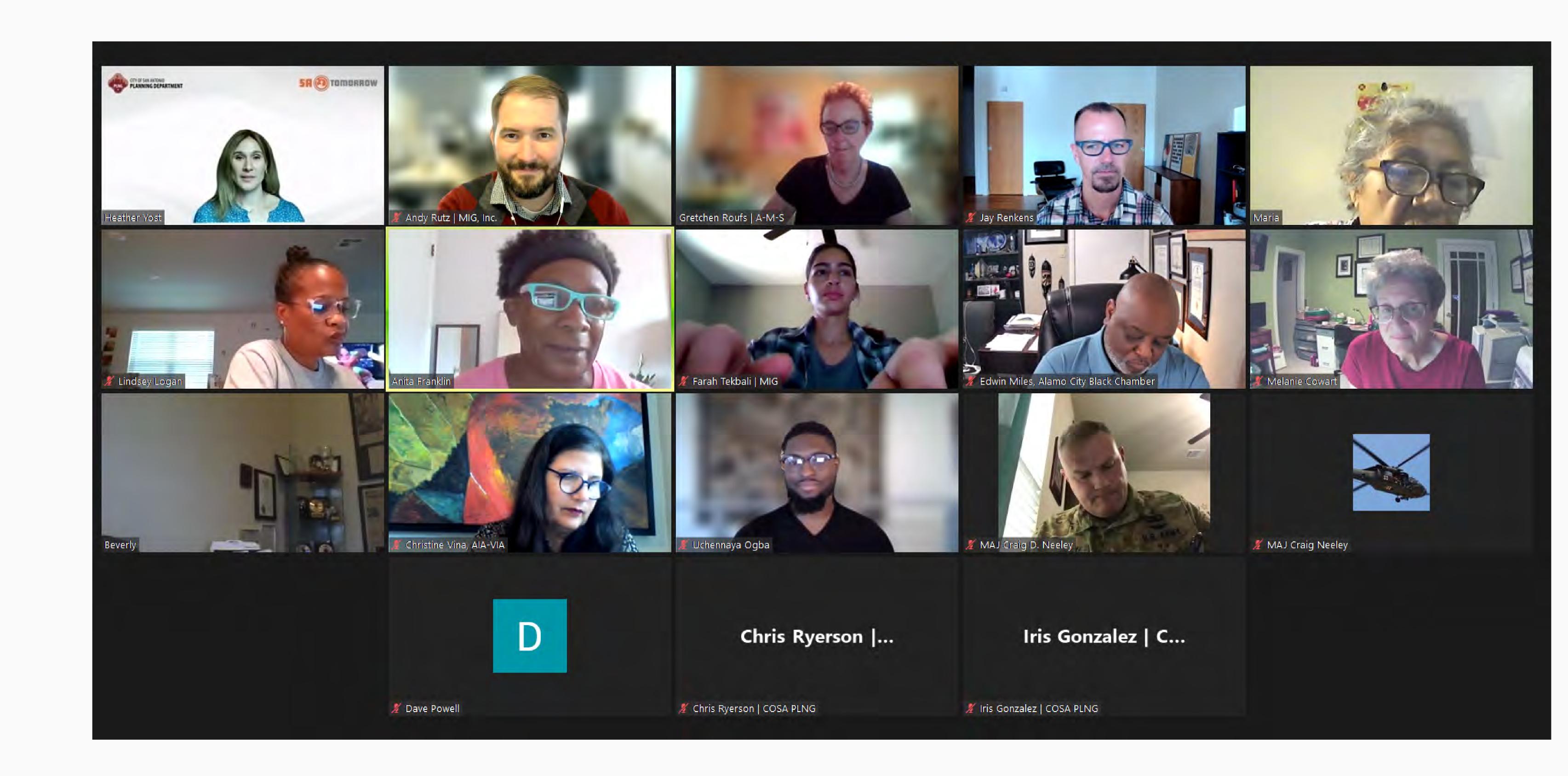
Major Craig Neeley, Martindale Army Heliport - Mission that supports local citizen; great location for training

Potential Additions to the Planning Team:

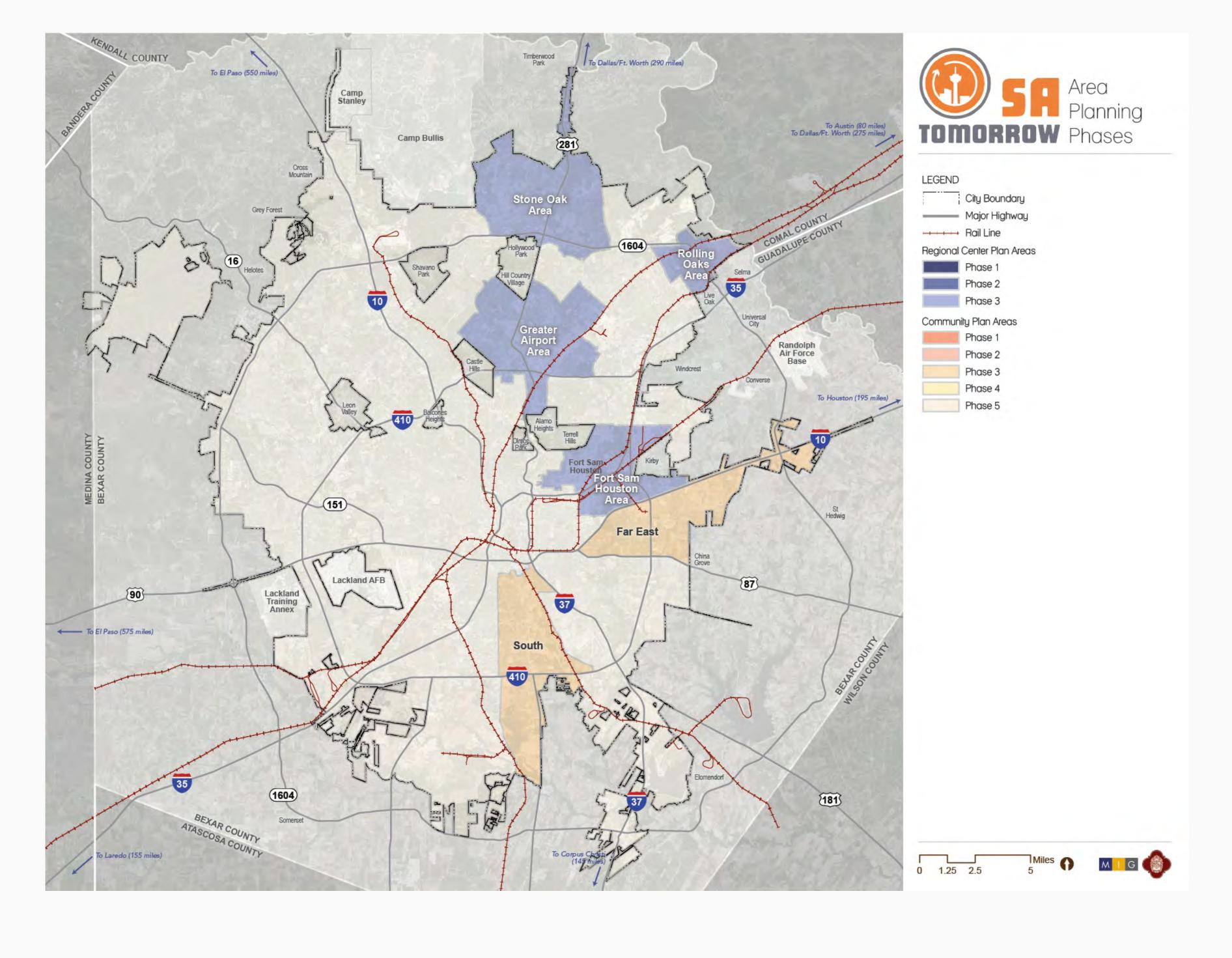


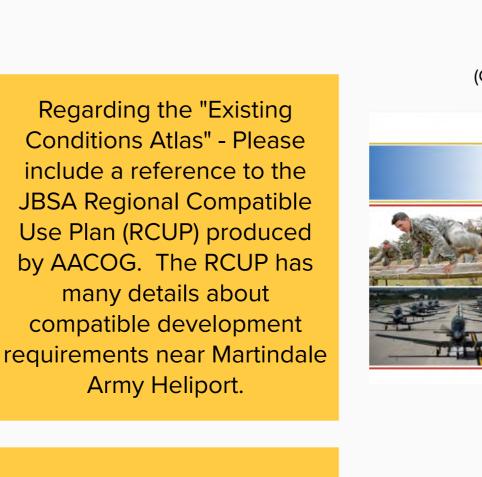


Have an easel-size map at in-

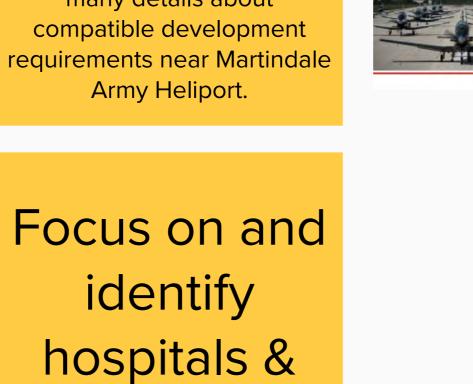


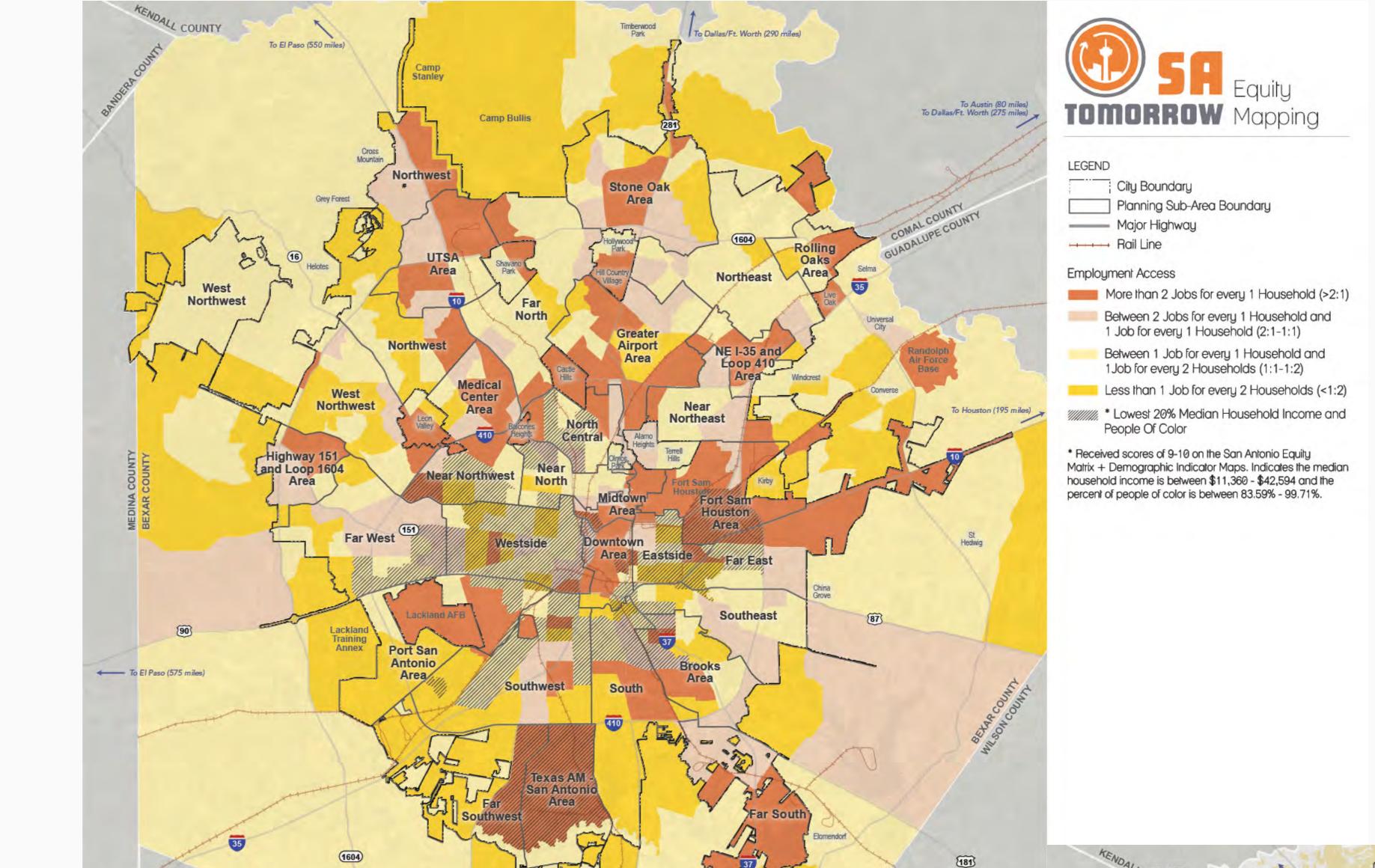
EXISTING CONDITIONS:

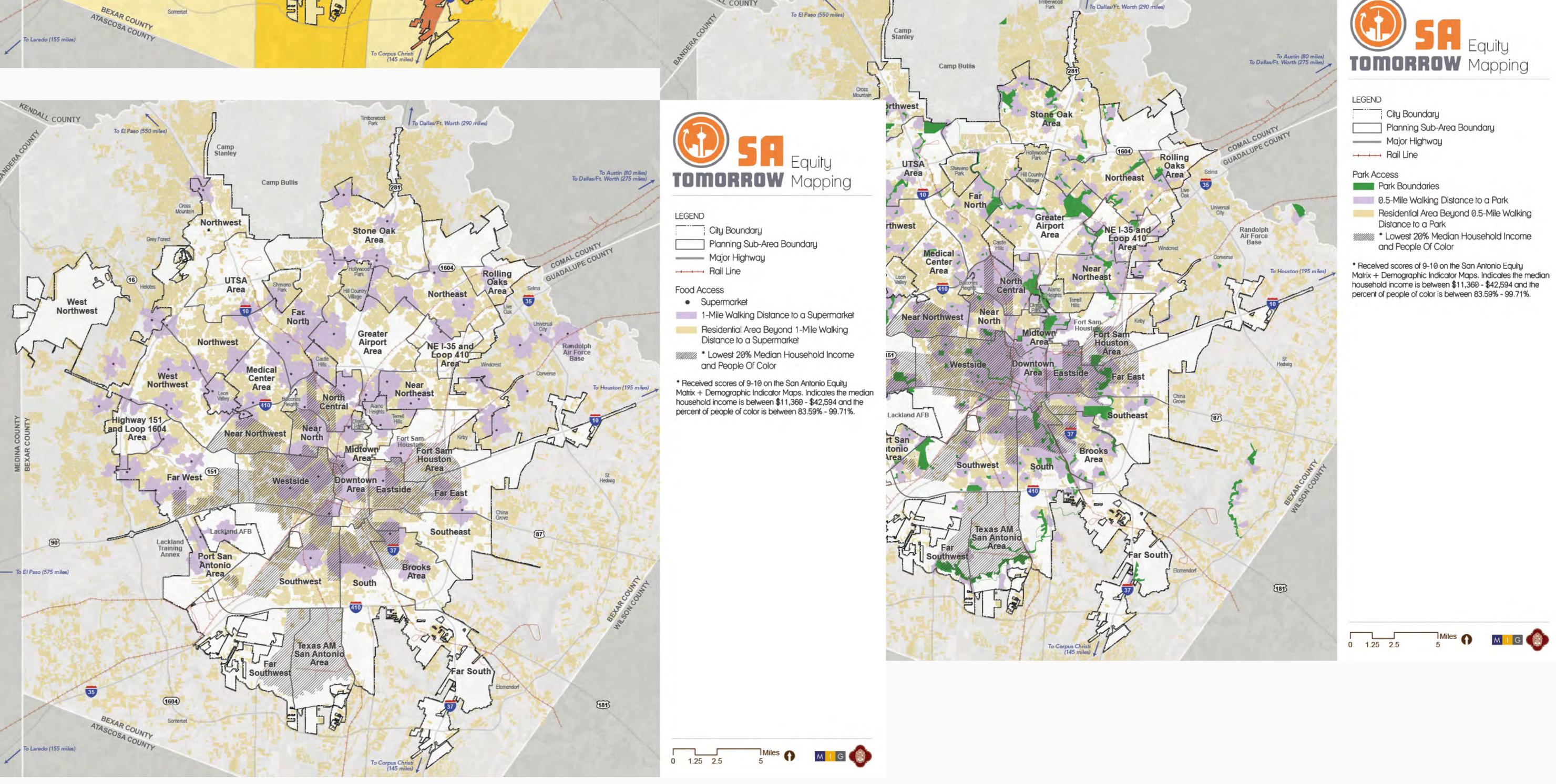


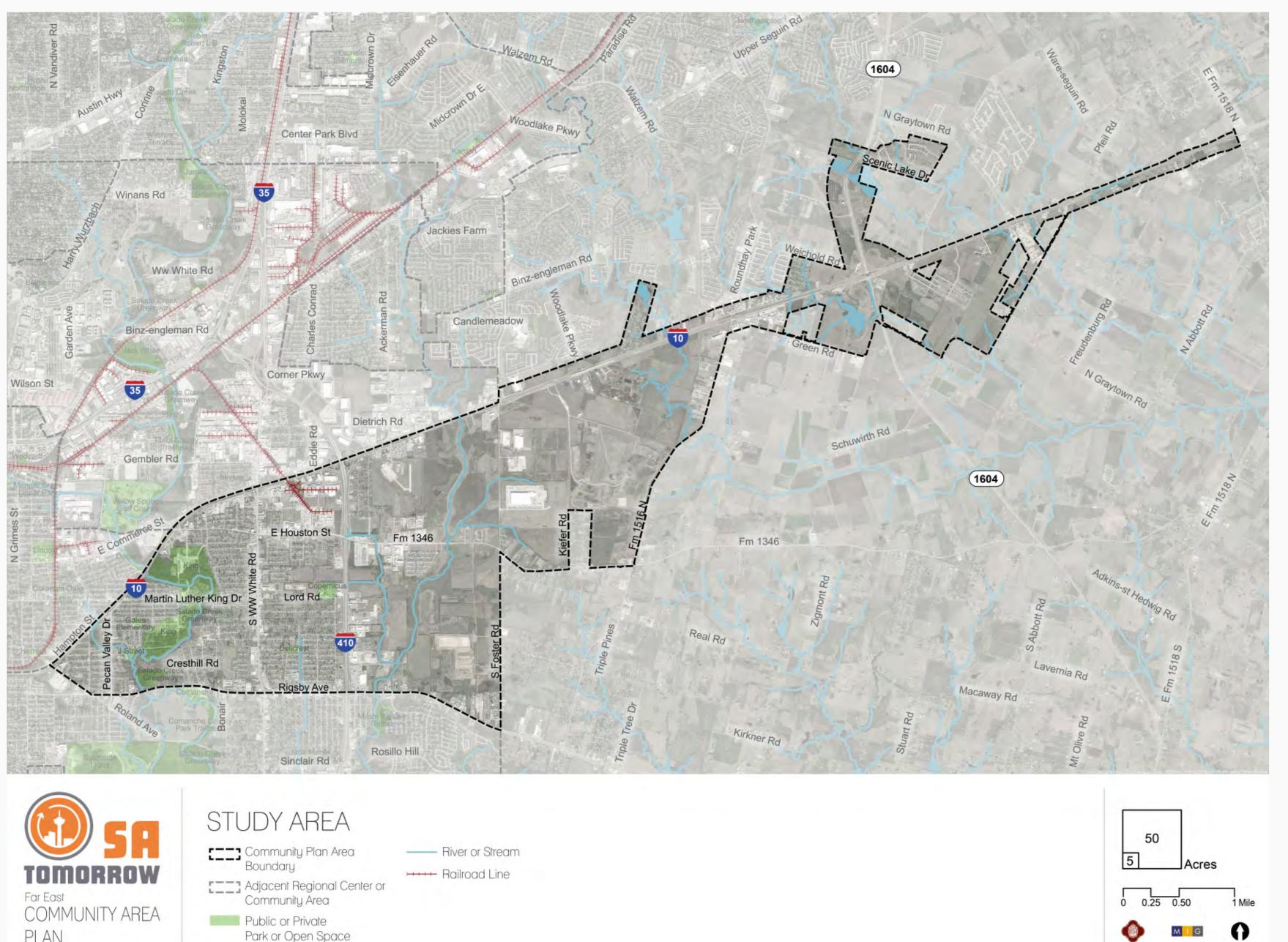


medical care





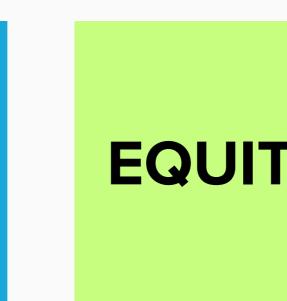




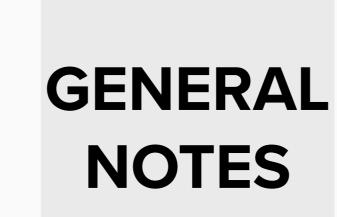


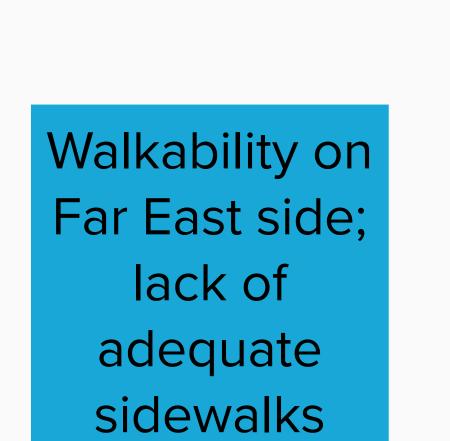




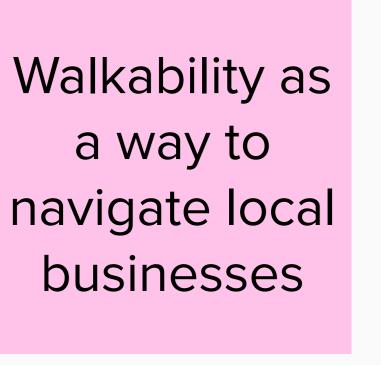












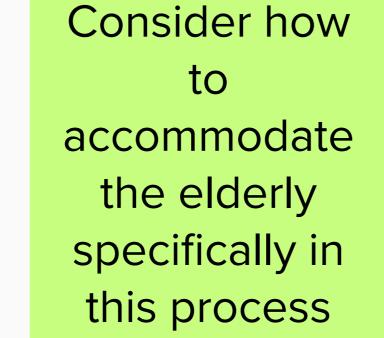


The more 'far

east' you go,

retail, office





Need for

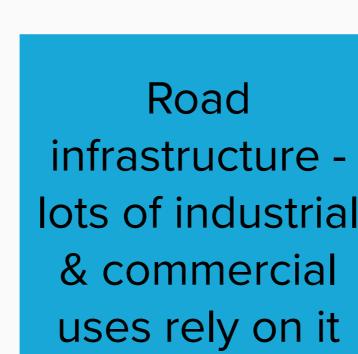
healthcare in the

area to ease the

pressure of

traveling outside

the area



Include Amazon

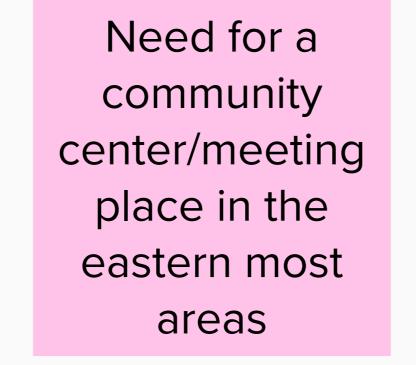
and HEB that

utilize the area;

balance with

housing needs

EXISTING



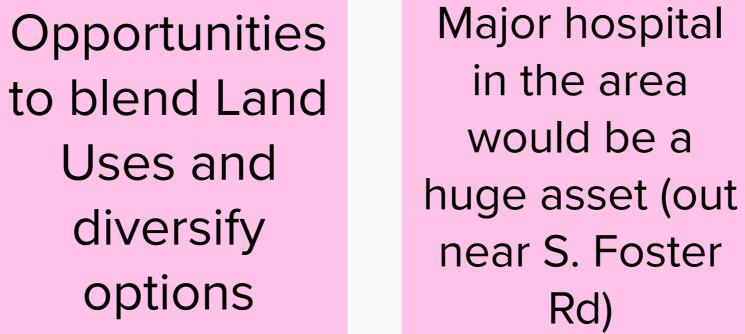
Huge need for an

HEB Plus since we

have the HEB

warehouse

already in the area





nfrastructure

& drainage -

especially

post-rain

event



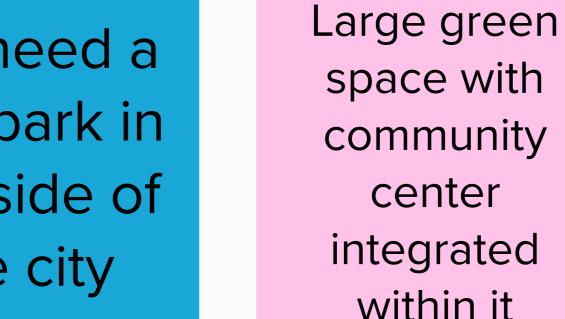


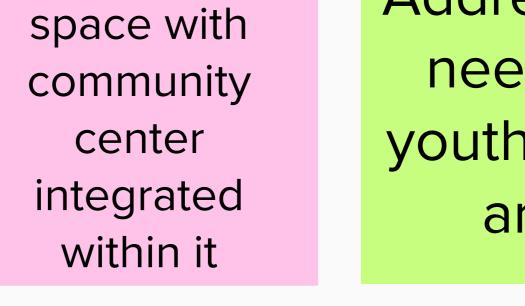
Community or

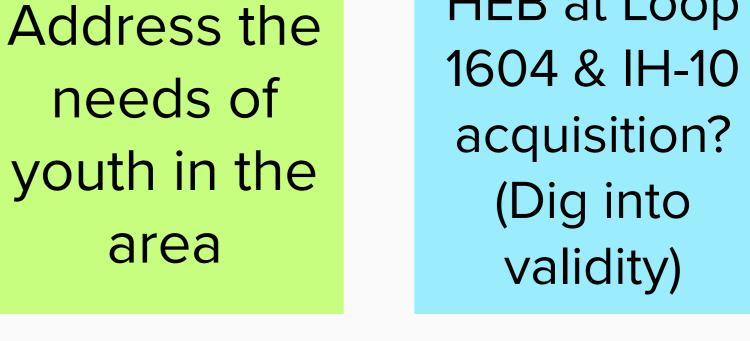
Regional Park

to serve the

Eastside

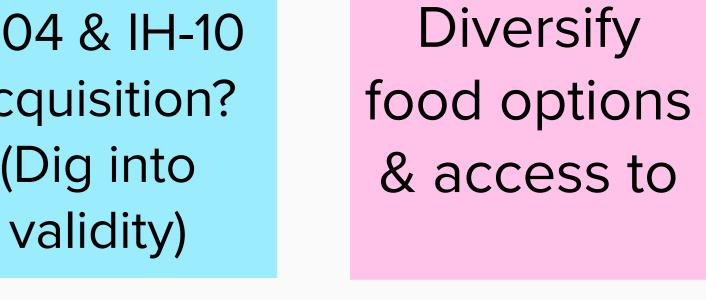






A lot of

green!



Entertainment

District in the

area; safe

access to it

HEB at Loop

More

frequent VIA

bus access

Strong community of bicyclists in the area

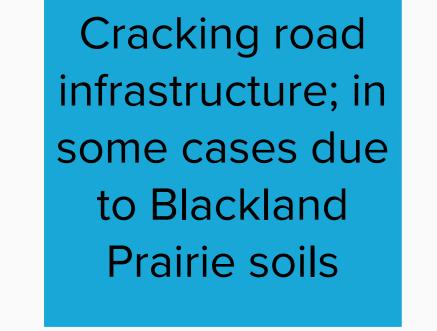
Have a large,

blow-up map of

the Planning

Area at all in-

person



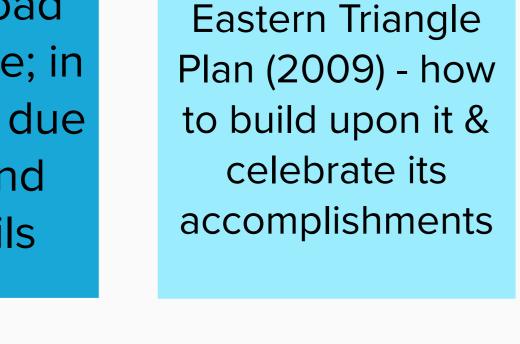
Take into account

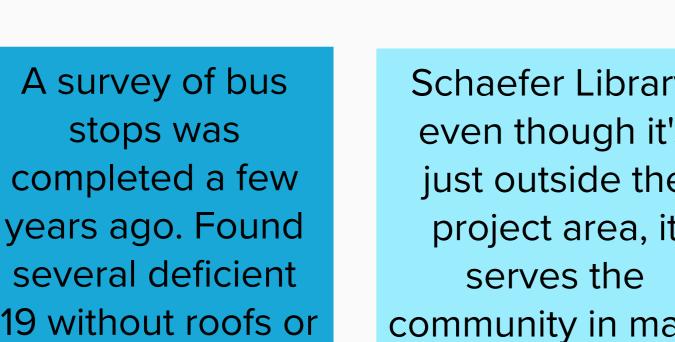
the JBSA Regional

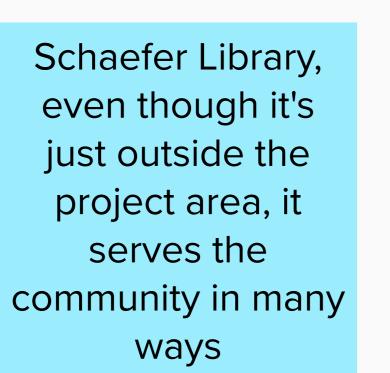
Compatible Use

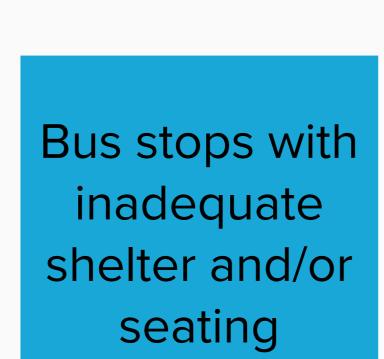
Plan (RCUP) in the

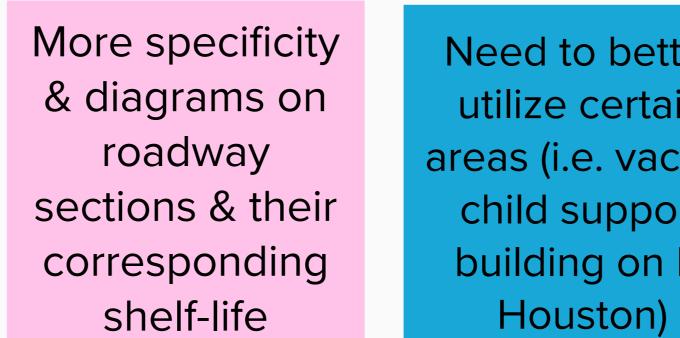
planning process

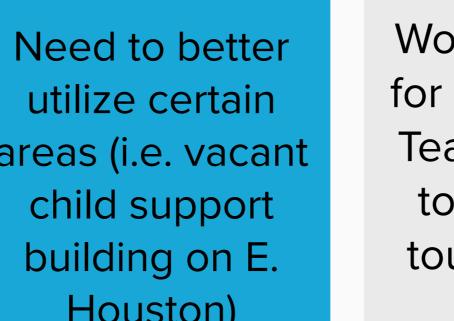


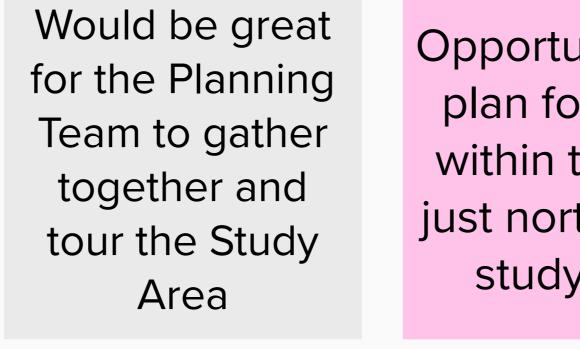


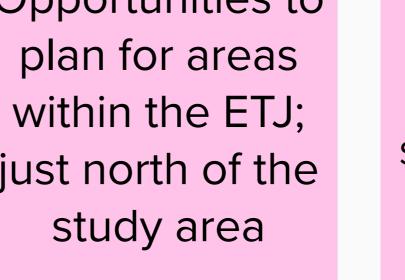












Opportunity to

reinforce

community

amenity asks

from adjacent

subarea plans

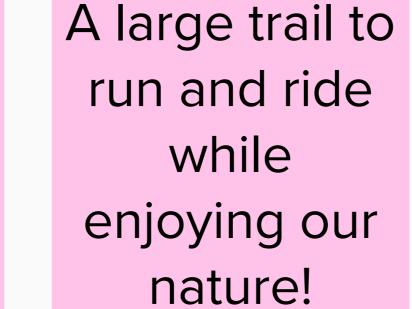


Traveling to

medical care

is a

challenge



Less



Community

pools for the

youth

Additional residential & amenities for the residents; less industrial uses

Arts District; tie to history (i.e. San Anto Cultural Arts); Satellite

A park that you can drive through, not drive around! museum

meetings Flooding along Rosillo Creek and stormwate floods to Martindale

Currently no emergent care in area - residents would like something like **Baptist or Mission** Trails

Large dump/ area (need more info)

Fill in gaps between

benches)

residential & industrial areas east of Foster Road with good transitions between uses

Maybe have lunch at the D2 Senior Center as part of the bus tour