TOMORROW

South Area Community Area Planning Team Meeting #9 Updated Mobility Recommendations, Updated APS Map and Draft Strategies, Overview of NPP

XXX

XXX

Planning Team Attendees: Debora Gonzalez, CoSA Planning Department XXX Chris Ryerson, CoSA Planning Department Jay Renkens, MIG Saul Vazquez, MIG Marco Hinojosa, MIG



Updated Mobility Recommendations: Review updated mobility recommendations, and introduction of the draft mobility map and graphics

Updated Amenities & Public Spaces Map and Draft Strategies: Review updated Amenities & Public Space map and introduction of draft strategies

Overview of Neighborhood Profile and Priorities: Overview and status update of the NPP along with review of overarching themes

## Vision

The South Community Area helps multi-generational households, residents, and businesses thrive by respecting, celebrating, and safely connecting the area's rich history and authenticity, community destinations and gathering places, and family friendly recreational amenities with clean and green infrastructure.

Goals

Goal 1: Improve comfort and safety through urban greening and integration of sustainable growth of artists, makers and the creative class. infrastructure.

Goal 2: Promote quality development that is compatible with existing neighborhoods and includes additional housing and employment options for existing and new residents.

Goal 3: Attract and grow clean industries with well-paying, quality jobs for local residents.


Goal 4: Leverage heritage tourism and ecotourism to grow existing and new small businesses.

# Goal 5: Support and cultivate retention and


Goal 6: Increase access to healthy food, health care and recreational amenities for all residents.

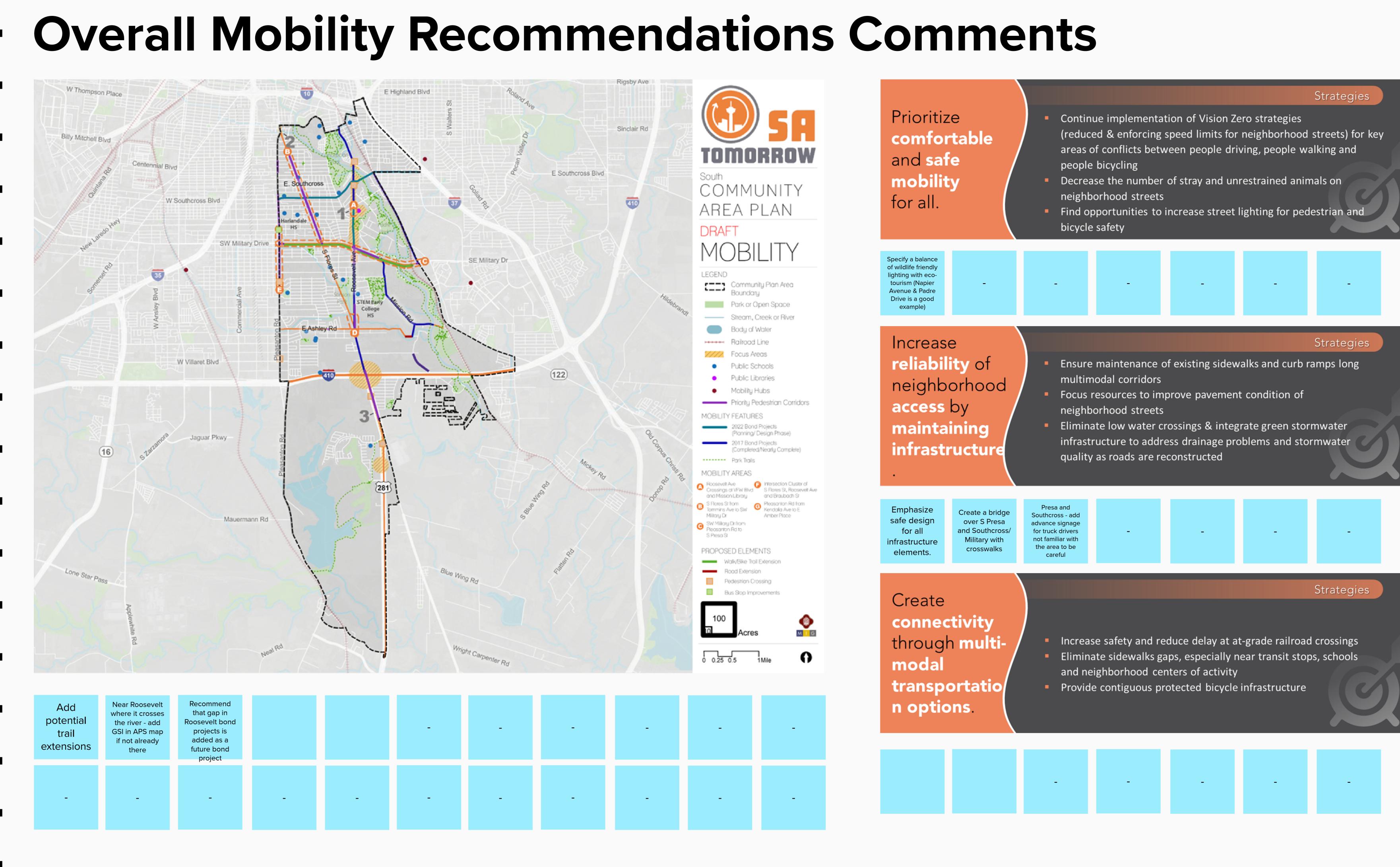
Goal 7: Utilize existing mobility routes to create multi-modal connectivity and transportation options from the South Community Area to major hubs in the City.

### **General Comments**



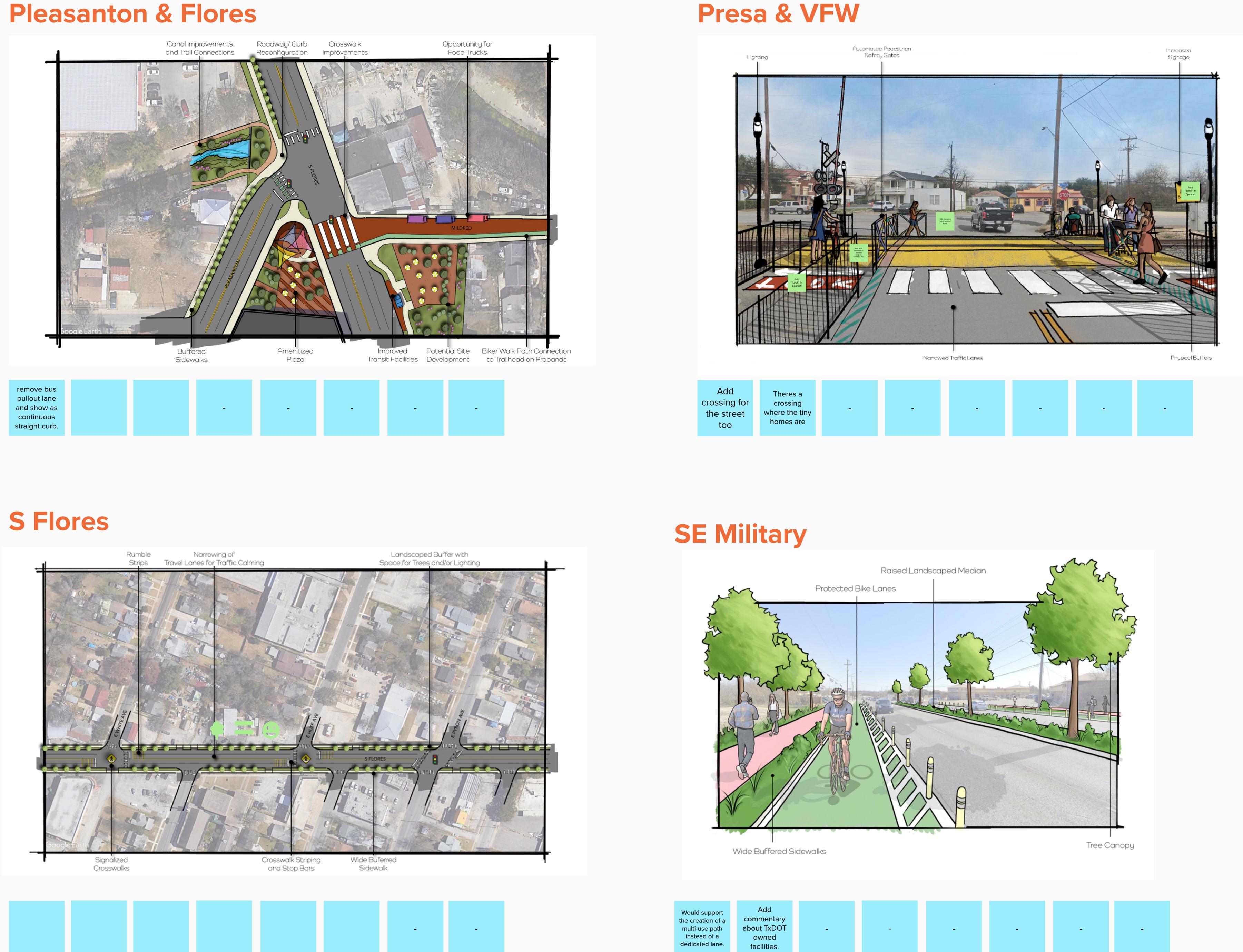


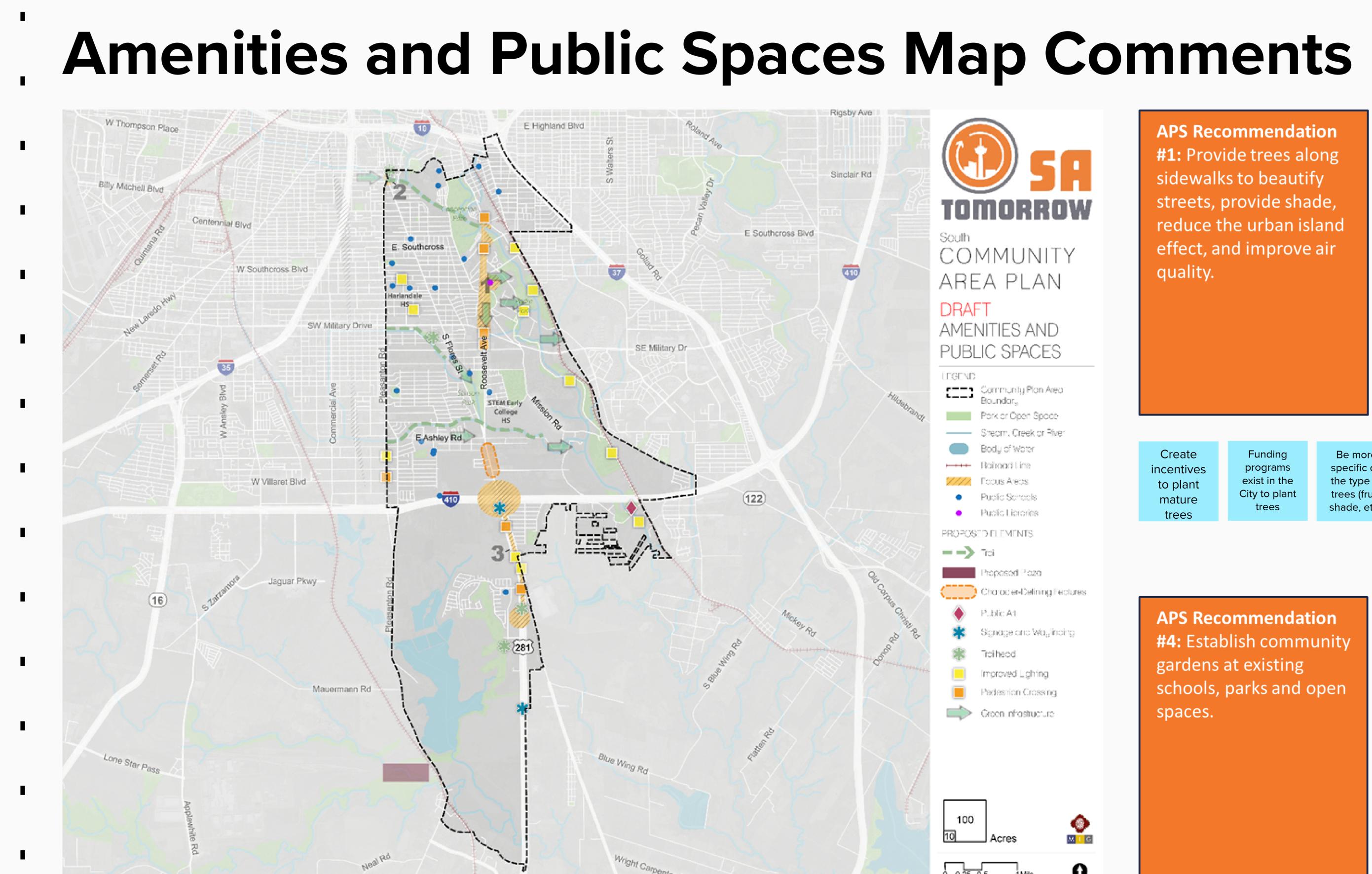




## **Mobility Sketches Comments**










| lair Rd      | EVENCE<br>Cormunity Pion Area<br>Boundors                                                                                                                                                                                                                                                                                                                                                  | APS Recommendation<br>#1: Provide trees along<br>sidewalks to beautify<br>streets, provide shade,<br>reduce the urban island<br>effect, and improve air<br>quality. |                                            | <ul> <li>APS Strategy 1.1: Incorporate trees into streetscape enhancements and improvements.</li> <li>APS Strategy 1.2: Encourage planting of trees along the back of sidewalks on private property.</li> <li>APS Strategy 1.3: Create a neighborhood planting program to plant new trees and maintain existing trees.</li> </ul> |                                                                                                     |                                                                          |                                                                           |                | APS Recommendation<br>#2: Create east-west trail<br>connections that<br>intersect with existing<br>north-south<br>connections. |                                                                |               |
|--------------|--------------------------------------------------------------------------------------------------------------------------------------------------------------------------------------------------------------------------------------------------------------------------------------------------------------------------------------------------------------------------------------------|---------------------------------------------------------------------------------------------------------------------------------------------------------------------|--------------------------------------------|-----------------------------------------------------------------------------------------------------------------------------------------------------------------------------------------------------------------------------------------------------------------------------------------------------------------------------------|-----------------------------------------------------------------------------------------------------|--------------------------------------------------------------------------|---------------------------------------------------------------------------|----------------|--------------------------------------------------------------------------------------------------------------------------------|----------------------------------------------------------------|---------------|
| and comments | <ul> <li>Pork or Open Space</li> <li>Sheam, Creek or Piver</li> <li>Body of Water</li> <li>Body of Water</li> <li>Bohaad Line</li> <li>Focus Aleas</li> <li>Public Schools</li> <li>Public Characteris</li> </ul> PROPOSED FLEMENTS PROPOSED FLEMENTS Proposed Plaza Character-Delining Fectures Valid A1 Signage and Waylinding Froihead Incihead Padestion Crossing Green infrastructure | incentives programs spectrum<br>to plant exist in the the<br>mature City to plant tree                                                                              | re<br>Co<br>A<br>re<br>A<br>Ci             | PS Strategy 4<br>esidents on he<br>ommunity ga<br>PS Strategy 4<br>esources and<br>PS Strategy 4<br>reate commu<br>ast residents                                                                                                                                                                                                  | ow to effect<br>rden.<br>. <b>2:</b> Connect<br>supplies to<br>. <b>3:</b> Identify<br>nity gardens | ively maint<br>residents t<br>create com<br>potential lo<br>s to help en | ain and star<br>co existing<br>munity gard<br>ocations to<br>sure that al | lens.<br>I Far | <b>#5:</b> Redu<br>of parkin                                                                                                   | Call out<br>"street to<br>creek"                               | ount<br>other |
|              |                                                                                                                                                                                                                                                                                                                                                                                            | about type of community gardens (fruit. South Area peop                                                                                                             | lucate<br>le where<br>nmunity<br>ens exist | community                                                                                                                                                                                                                                                                                                                         |                                                                                                     |                                                                          |                                                                           |                | Add example of<br>improvements that<br>can be made when<br>reclaiming parking<br>lots and<br>impervious<br>surfaces.           | Call out<br>adding tree<br>canopy as a<br>good<br>improvement. |               |

### **Roosevelt & S Flores**



gy 2.1: Create new and enhance existing

APS Strategy 2.3: Enhance connections to and access points along existing and future trails.

**APS Strategy 5.1:** Identify larger underutilized parking lots and initiate discussions with property owners about improvements. **APS Strategy 5.2:** Provide technical assistance for property owners that are willing to improve surface parking lots APS Strategy 5.2: Explore a policy requiring all or a minimum percentage of new and improved parking lots include pervious materials and green stormwater

features.

APS Recommendat **#3:** Increase the an f lighting at parks ar APS Strategy 3.2: Work with de blic spaces to allow lighting around public areas as part of new em to be utilized du mes of the day. APS Strategy 3.3: Integrate impr park maintenance and improvement project